





HOMELAND OF THE VIKING KINGS, NORWAY'S **BIRTHPLACE**

BECAME THE FIRST ROYAL THRONE OF NORWAY.

NORDVEGEN HISTORY CENTRE TELLS THE STORY ABOUT HOW AVALDSNES ^

TROM THE VIKING FARM.

In Norway, and at the heart of Fjord Norway, you will find the Haugesund region. This is the Homeland of the Viking Kings - Norway's birthplace. Here you can discover the island of Karmøy, where Avaldsnes is situated – Norway's oldest throne.



PRIOR TO the Viking Age, Avaldsnes was a seat of power. Avaldsnes is therefore a key point in understanding the tate, which was to become Norway's oldest throne.

at Avaldsnes. Such power-continuity does not exist any- history of Norway. where else in Scandinavia.

This is where the Vikings ruled the route that gave its fundamental importance of voyage by sea in terms of name to Norway - the way north. Around 870 AD, King Norway's earliest history. The foundation stone of mod-Harald the Fairhaired made Avaldsnes his main royal es- ern Norway was laid in 1814, but the country's historical foundation is located at Avaldsnes.

From the time the first seafaring vessels were built in the Today, one can visit St. Olav's church at Avaldsnes, as late Stone Age and up to the Middle Ages, the seat of well as Nordvegen History Center, and the Viking Farm. power of the reigning princes and kings has been located These are all places of importance for the Vikings and the



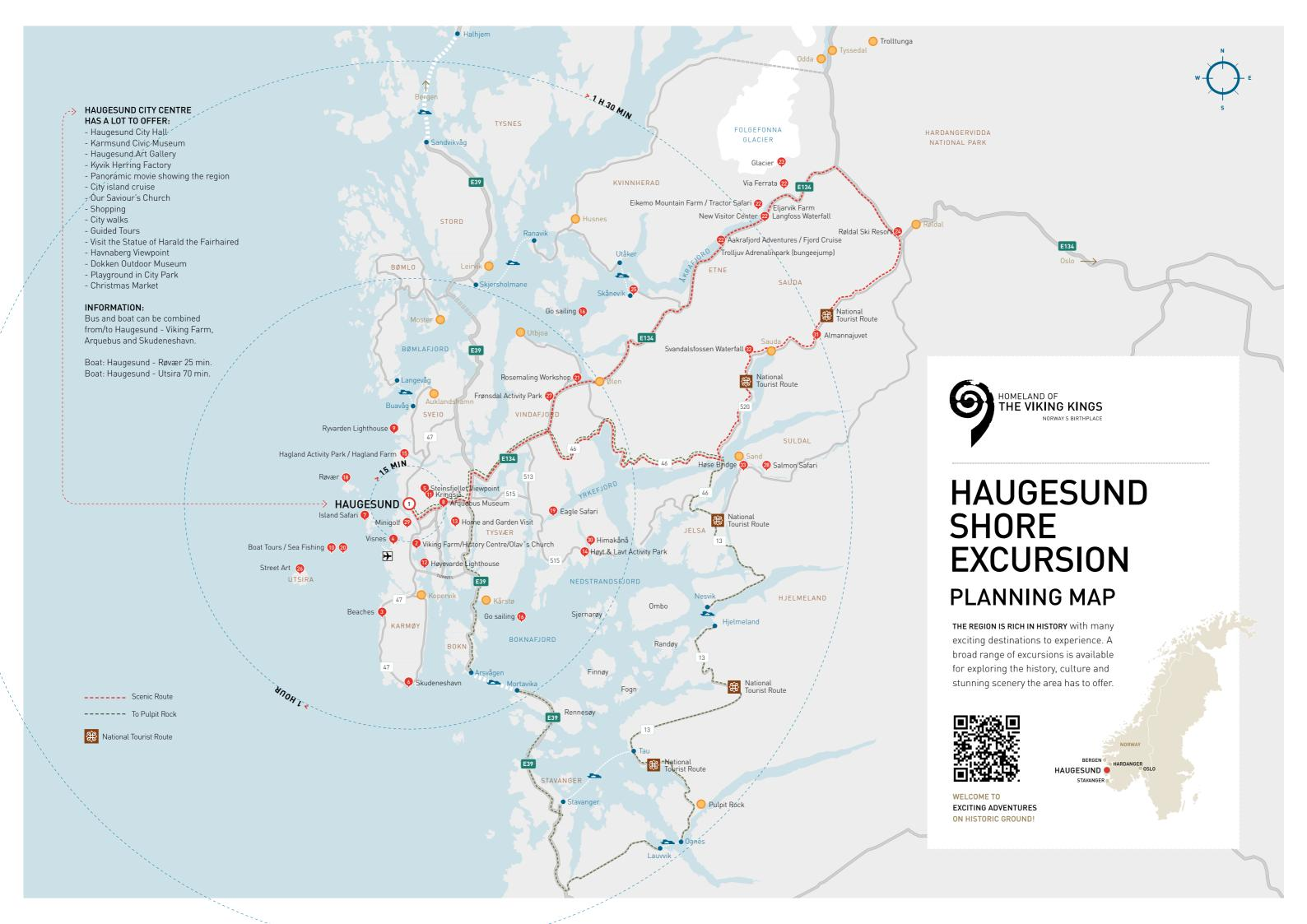




HAUGESUND

In the heart of Norway's south-western cruise region. Experience fjords, waterfalls, coastal and city culture, the unique Viking history, glacier, mountains, and idyllic islands. The region offers a wealth of natural wonders just waiting for you to explore!







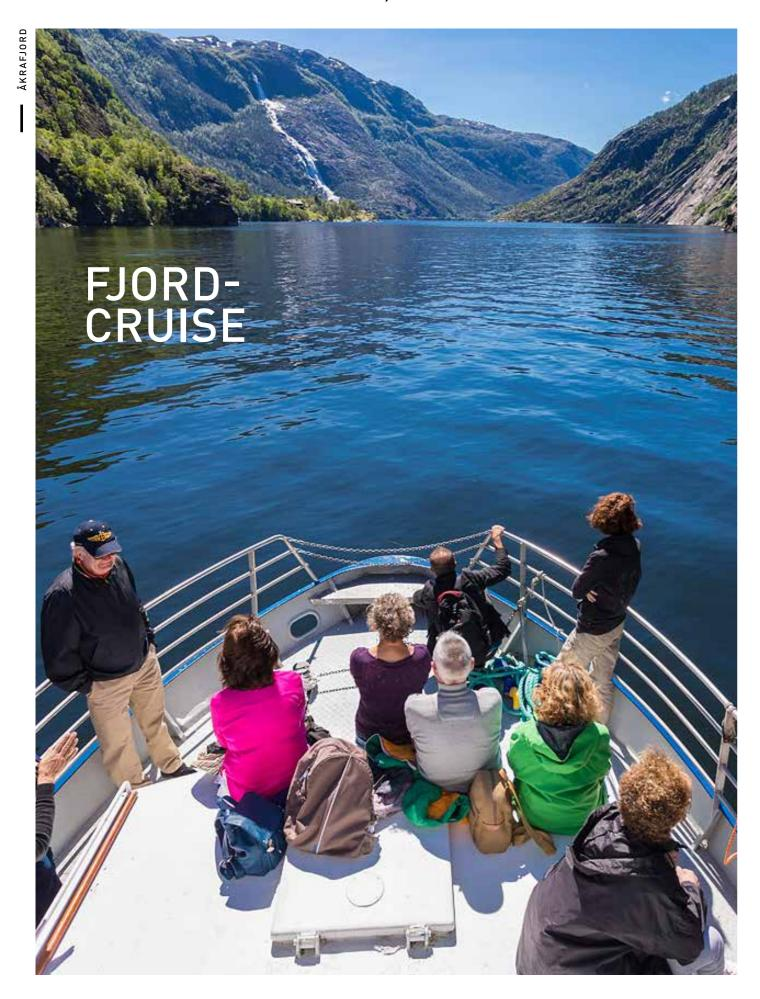






1

13









M/S "SUNNHORDLAND" CAPACITY: 180 PAX

Providing this extra boat capacity in Åkrafjord is also possible. However it is necessary to book and confirm this extra capacity earlier than with the "normal" capacity.

← M/S "STEIN VIKING" CAPACITY: 50 PAX















THE LOCAL HOSTS





FJORD CRUISE


In Åkrafjord cruise passengers can experience a Tractor safari, fjord cruise and hiking to the top of the waterfall. We bring them on an amazing journey from coastland to fjordland with high mountains and roaring waterfalls.






HIKING TO THE TOP







An exciting tractor safari brings you to a place you would never think it was possible to live. Enjoy mountain farm life with goats and the people who live here.





LANGFOSS WATERFALL

- HIKING TO THE TOP

Langfoss is the fifth highest waterfall in Norway. The total vertical height is 612 meters.

cheese from the mountain farm.

through the pine forest. Some places, and municipality of Etne.

THE PATH UP along Langfoss was originally especially when you are above the timberthe old mountain road from the Eljarvik farm line, provide wonderful view points. You look to Langfoss Mountain Farm, located on the down at the Eljarvik Farm and beyond Åkraplateau above the waterfall. There is a lot of fjorden Fjord. To the north you see Mosnes great stonework along the trail. Earlier gene- and into the valley that forms the southern rations of farmers struggled up and down end of Folgefonna National Park. The Folgewith livestock and heavy loads of butter and fonna Glacier is towering in the background towards the summit at 1638 meters above The first part of the walk is steep, going up sea level, which is the highest point in the

- Means of transport: bus. The walking trip will take you about 3,5 hours return to the top. Half way/view point 1,5 h.
- Activity level: Active
- Elevation: 640 meters above sea level
- Length trail: 1750 m















LUNCH AT ELJARVIK GARD

The local hosts welcomes you to Eljarvik Farm, where you will be served a delicious lunch of local food.





ROUNDTRIP - A TOUR FULL OF CONTRASTS





RØLDAL STAVE CHURCH 1



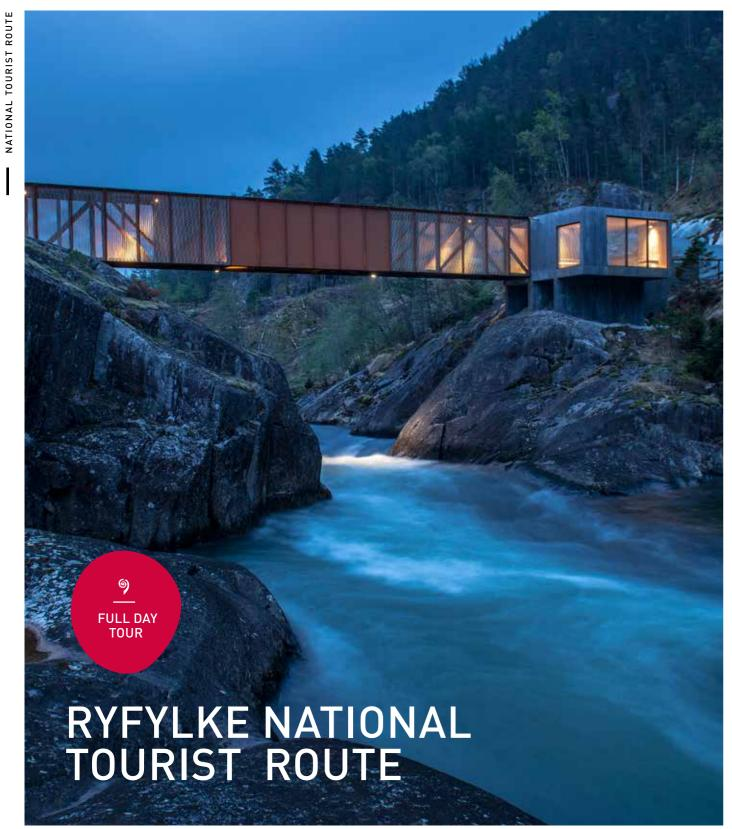
RYFYLKE NATIONAL TOURIST ROUTE 🕇





ROUNDTRIP





The National Tourist Routes were an initiative set up by the Norwegian Public Roads. Administration to identify the Norway's key scenic roads and pepper them with spectacular architectural pit stops. More than 50 architects, landscape architects, designers and artists has been engaged to facilitate the experience of nature, while also appearing as an attraction in its own right. The drive along the Ryfylke National Tourist Route is a trip full of contrasts. Here you will encounter high barren mountains, lush hillsides, sheer

mountainsides and deep fjords.

www.nasjonaleturistveger.no/en/routes/ryfylke

ATTRACTIONS ALONG THE ROUTE:



ALMANNAJUVET

The Allmannajuvet zinc mines are a disused mining works in Sauda. The mines were in operation from 1881 to 1899. Today, the mining area is a museum. The plain buildings in the gorge are designed in an industrial construction style to embody the story of the mines.

ARCHITECT: Zumthor & Partner



HØSE BRIDGE

Høse bridge lies in the village of Sand, the administration centre of Suldal municipality. Suldal is a large producer of hydroelectric power, and rural tourism, mining and aguaculture provide supplementary industries. Høse bridge is a footbridge over the Suldalslågen river. It lights up beautifully on dark autumn and winter nights and leads to the recreational area across the river.

ARCHITECT: Rintala Eggertsson Architects



SVANDALSFOSSEN

The Svandalsfossen waterfall is a mighty spectacle when the river runs high. The 540 steps bring visitors into close proximity with the powerful waterfall and the lush, magical vegetation that characterises the area.

ARCHITECT: Helge Schjelderup, Arkitektkontoret Schjelderup & Gram



BLOW YOUR OWN SOUVENIR



BE A GLASS ARTIST, BLOW YOUR OWN SOUVENIR FROM HAUGESUND.

Formbar Glassverksted is a glassblowing workshop that creates beautiful and unique products, art projects, and high-end design pieces. As trained glassblowers, the three proprietors draw on different strengths and express themselves individually, which combined embraces a broad artistic outlook. The workshop is located in the city center of Haugesund. CAPACITY: 14 people per hour



GARASJEBRYGGERIET

Haugesunds first brewery- established in 2012. The brewery search, scientifically, for the true taste of the Haugesund region while producing craft beer in Haugesund. They also have a factory outlet store for the beer they produce, open on Saturdays.

BOOKING AND PRICES:

bjorn@nordvegen.no garasjebryggeriet.no T: +47 913 74 740



SKUDENES BRYGGERI

Skudenes Bryggeri, founded in 2014, is a small micro brewery producing a wide selection of local beer. The brewery is located in Skudeneshavn, situated at the southern tip of Karmøy and is said to be one of Europe's best well kept old towns.

BOOKING AND PRICES:

post@skudenesbryggeri.no T: +47 922 39 373 skudenesbryggeri.no














SALMON FARM AND AQUACULTURE CENTRE AT RØVÆR ISLAND

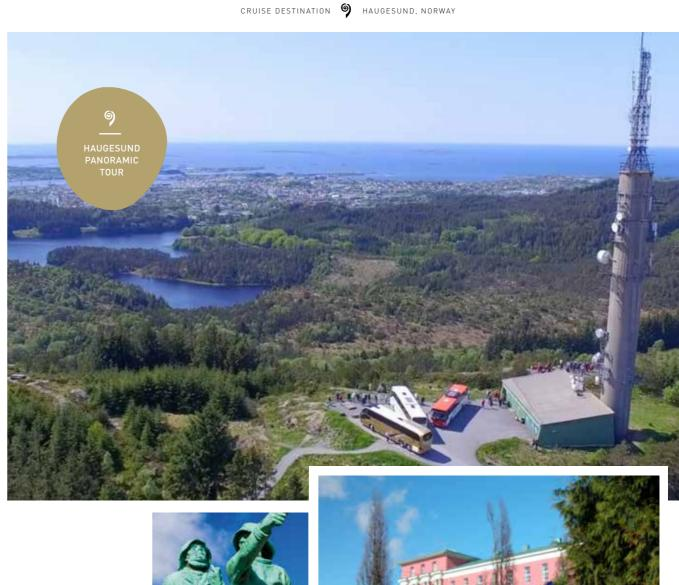


Røvær island is home to 110 inhabitants and one car. Just a 25 minutes boat ride away from Haugesund. Fish farming is a large and important business along the Norwegian coast, and you can become familiar with this modern industry at the aquaculture centre. You'll also get to know the tiny creatures, seabirds and fish which flourish around Røvær.

The exhibition is compact and provides an easy-to-understand introduction to big and exciting subjects such as aquaculture, history, the environment and natural conditions. Interactive screens provide in-depth information, games and activities. The trip includes visits to a salon farm at sea.







PANORAMIC TOUR

Experience the heart of Haugesund and get a good introduction to this small but vibrant city.


AMONG THE THINGS YOU WILL SEE ARE:

- The City Hall, which is considered Norway's most beautiful city hall
- The upmarket area at Salhus Road where all the wealthy ship owners lived in the 1800's
- Haraldshaugen the place in Snorre's Sagas where the Harald Fairhaired is buried.
- Steinsfjellet Mountain view point admire the view of the mighty North Sea from this vantage point.

- Duration: 2 h
- Roundtrip: 24 km/15 miles
- Means of transport: bus
- Activity level: 1 (easy)

HAUGESUND PANORAMIC TOUR





GUIDED WALKING TOUR FROM THE CRUISE PIER



COASTAL PATH

Slightly north of Haugesund city centre you will find the coastal trail that lets you wander along the shore in a historic area. You may experience the ocean in all kinds of weathers, Norway's only national monument and you'll meet wild sheep that helps maintaining the cultural landscape along the ocean.

THE RISING TIDE

By Jason deCaires Taylor

The four hybrid sculptures fuse oil extraction machinery with the equine form, referencing the now retired working horse whilst drawing attention to our ongoing dependency on fossil fuels and the potential apocalyptic outcome of climate change. The sculpture questions Who is in charge? and Where are we heading?

The Rising Tide was initially on exhibition in the River Thames, London.




44

HAUGESUND PANORAMIC TOUR









AVALDSNES

Travel back in time to experience Avaldsnes. The site is home to the first king of Norway – Harald the Fairhaired.

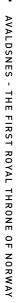


- Duration: 2-3 h
- Distance from cruise pier: 15 min
- Means of transport: bus or boat. Can be combined with bus and boat.
- Activity level: 1 (easy) 2 (medium)



AVALDSNES - THE FIRST ROYAL THRONE OF NORWAN















BE A VIKING - AND EXPERIENCE WHAT LIFE WAS LIKE IN THE VIKING AGE.

WHAT DID VIKINGS EAT, and how did they live? What was it like being a boy or girl in the Viking age, and what games did young Vikings play? How did warriors get strong enough to wield a heavy sword and shield? And why did the Viking kings choose to live right here, in Avaldsnes? In the Activity Pack "Viking for a day" you can dress like a Viking and experience what life was like in the Viking age.



- Distance from cruise pier: 15 min
- Means of transport: bus or boat.
 Can be combined with bus and boat.













SKUDENESHAVN - THE WHITE HAVEN BY THE SEA

Historic Skudeneshavn is one of the most well-kept old wooden house towns of Europe and a quiet harbour for tall ships and small boats alike. With its narrow streets, the idyllic harbour and the old white wooden houses may charm you to stay for longer than you have planned to.

- Distance from cruise pier: 50 minMeans of transport: bus





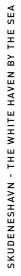






HISTORIC SKUDENESHAVN IS A STILL-THRIVING, REAL-LIFE 19TH CENTURY CLIPPER TOWN.














THE MUSEUM IN MÆLANDSGÅRDEN

The museum is situated in the old, preserved wooden building in Skudeneshavn.

The museum provides an insight into how the town grew in the 1800s during the rich herring fishery period.

You can see how a middle-class family lived 150 years ago. The museum also contains a shop from 1840, a merchant's house, a dentist's surgery, seahouses and old workshops filled with fishing equipment and boats. There is also a separate thematic exhibition on seafaring and agriculture. Mælandsgården Museum is unique because all of its exhibits have remained in their authentic environment.







This is a unique opportunity to get inside and feel the authentic atmosphere. Hear the history told by enthusiastic locals while tasting their traditional food and drinks. Cherish yesterday, live today and dream for tomorrow together with the married couple Eli and Knut who share their knowledge of the town's history and their joy of an active life in this old historic town.

Guided tour outdoors. Visit the old bakery and brewery rooms. Taste local beers (or soft drinks) and "snacks" while Eli and Knut tell about the history of the house. Come inside the old lace factory "Blondefabrikken" and enjoy a bowl of the very tasty fish chowder made from today's catch and local vegetables. Art exhibitions inside Blondefabrikken will vary between local and internationally known artists.

- Distance from cruise pier: 50 min
- Means of transport: bus
- Total time in Skudeneshavn: 3 hours






Close to Haugesund City Centre is an area featuring untouched nature.

THE LANDSCAPE WAS FORMED during the Ice Age thousands of years ago. Here you can find more than a hundred wild sheep. Several paths lead to Kringsjå

Mountain Farm, and the area is open to visitors all year. The Kringsjå cottage is situated only a 15-minute walk away from the best viewpoint in Haugesund - Steinsfjellet Mountain. In bad weather it can be a good idea to get into to the warm cottage, preferably with a cup of coffee or hot chocolate in front of the fireplace. Goats and wild sheep have permanent pasture here. There is also a playground and an outdoor fireplace.

- Distance from cruise pier: 15 min
- Means of transport: bus + 25 minutes of walking,
- Dining can be included





FROM KARMØY TO NEW YORK

DID YOU KNOW that the copper used in the Statue of Liberty in New York came from Karmøy? At the Mining Museum of Visnes you can learn about the history of the mining community, which consisted of about 3000 inhabitants in the 1800s. Take a stroll in Director Charles de Franse's elegant garden and view the remains of the old melting works out by the sea. This is an adventure for the children too - the mining playground is very popular. The Visnes Natural History Collection contains birds and animal species native to Karmøy. You can also study the fauna and flora of the area.

TOUR FACTS


- Distance from cruise pier: 15 min
- Means of transport: bus





HELICOPTER TOURS

SEE THE Haugesund region, the Folgefonna glacier, Langfoss Waterfall or the Pulpit rock from above. We offer helicopter tours from the cruise pier.





RØVÆRHOLMEN LIGHTHOUSE

Røværsholmen Lighthouse, established in 1892, on the west coast of Haugesund. You can reach the island only by boat or by helicopter.



RØVÆR ISLAND



Røvær is an island located 25 minutes off the coast of Haugesund and is home to 110 inhabitants and one car.

ENJOY A FJORD CRUISE between city islands, and out in the open towards the North Sea. A guided tour on the island will give you a glimpse of its history. Follow a marked path which includes a 1000-year old Viking settlement and a museum depicting Røvær's history.

- Duration: 2.5 h
- Distance from cruise pier: 25 min
- Means of transport: boat
- Activity level: 2 (medium)





HAUGESUND'S HISTORY AND EXCLUSIVE LOCAL FOOD

JOIN US FOR AN EXITING EXPERIENCE taking in Haugesund's history and enjoy exclusive local cuisine. The trip includes great nature, fabulous stories and a fantastic look at the city from the sea. With RIB boats you get many experiences in a short period of time and lunch is served at Høyevarde, a restored lighthouse from the 18th century. A RIB boat with a storyteller and guide will take you from the cruise pier through Smedasundet Sound and Karmsundet Sound and conclude at Høyevarde for a drink in the lighthouse followed by a 3-course lunch.

TOUR FACTS

- Duration: 3-4 h
- Distance from cruise pier: 20 min
- Means of transport: RIB boat
- Activity level: 2 (medium)
- Maximum pax per tour: 24





WHITE SANDY **DUNES**

By the North Sea

THIS IS A GREAT HIKE along the nature and heritage trail that runs from the village of Åkra to the village of Ferkingstad. Cultural and historical monuments lie in abundance between Åkra and the boathouse ruins at Hop. The hike starts at the north end of the beach at Åkra. From here you can enjoy the view of the white beaches stretching along the shore. The hike follows a natural path, and along the way you can see and sense a rich fauna and birdlife. At the south end of the beach the tour continues over to a historical area dating back to the Viking Age. Here, you will see stone monuments symbolizing the two daughters of King Augvald, one of our Viking kings. The tour continues to Ferkingstad Beach, where you can have a break and a snack. Afterwards, you can walk to the charming boat harbour, built in the 1960's. The tour finishes at the Fisherman's Memorial, a monument symbolizing local fishermen who lost their lives at sea.

- Distance from cruise pier: 40 min
- Means of transport: bus









STREET ART REBUS **AND GEOCACHING** AT UTSIRA ISLAND

The island – famously known as one of Europe's best places for bird spotting - has now become one of the most windblown and picturesque backdrops for European street art.

TOUR FACTS


- From cruise pier: 70 minutes by boat (commercial ferry).
- Means of transport: boat

The Street Art Rebus starts at the northern part of the island and outdoor activity based around GPS navigation. You can use a ends at the southern part. Look for different kinds of Street Arts smartphone, tablet or dedicated GPS unit to hunt for and find from each other.

and try to see what characterizes them and makes them different hidden geocaches all around the island. On Utsira there are over 60 hidden treasures.

Geocaching is high tech treasure hunting. It's a fun, family friendly





RYVARDEN LIGHT-HOUSE

AT RYVARDEN LIGHTHOUSE, the forces of nature will touch both body and soul. The headland seems to reach out and lift you towards where the huge sky meets the mighty sea. Whether the storms rage and you lean into the wind, or the sea is calm, the scenery will give you a breathtaking feeling.

After the lighthouse became automatic in 1984, the buildings have been used as a cultural centre. Here one can find a gallery, café, and museum.

TOUR FACTS

- Duration: 4 h
- Distance from cruise pier: 25 min
- Means of transport: bus + walking (30 min one way)
- Activity level: 2 (gravel road, marked path)



BOAT TOURS



WELCOME ON BOARD!

With the Cruise Port as starting point, we are happy to take our guests on a journey to the fjords in the Haugesund region - or to the islands in the west coast of Haugesund.

On the way from Haugesund the boat will sail in the strait Karmsundet. For the Vikings, this was the North Way - the way to the north - this is the strait that gave the name to the country

It is possible to order dining - or a kiosk on board can sell beverages, snacks and small dishes.

Welcome to a great experience!

Passenger capacity: 84









TO SAIL IS A BREATHTAKING EXPERIENCE. When the wind takes hold of the sails and all you see is the ocean, it is a breathless moment. We organize short cruises, fjord cruises and voyages. Sail ships "Johanne Karine" and "Seladon"





EAGLE SAFARI

FIRST PART of the sightseeing is by bus. Upon arrival at Yrkjefjorden Fjord you board the Johanne Karine (built in 1854) or the Kaia (built approx in 1860). A guide will explain all about the fjord, which is known for the many eagles living here, and hopefully you will get a closer look at these majestic birds.

- Duration: 5 h
- Distance from cruise pier: 40 min
- Means of transport: bus + boat
- Activity level: 2 (medium)

ISLAND SAFARI BY RIB BOAT

A spectacular way to experience nature, the sea and authentic island communities. Our guide gives us an introduction to the history of Haugesund right from the herring industry, which founded the city, to today's oil industry. We cruise out the Smedasundet and pass through the idyllic city islands, before heading west. The journey passes through islets and cuts to the inhabited island communities of Føynå and Røvær. These islands are unique, with narrow canals through beautiful scenery and many idyllic properties. We stop at Røvær to take in the special atmosphere.



- Duration: 2-3 hours
- Meeting point: Pick up at the pier 15 min walk
- Means of transport: RIB-boat



FJORD SIGHTSEEING BY BUS OR BOAT TO THE IDYLLIC FJORD VILLAGE NEDSTRAND

You will experience how Norwegian society has evolved and developed, seeing towns and villages set in scenic surroundings. By boat we cruise between islands and islets. On our journey through Karmsundet (Nordvegen) we pass the Viking farm at Avaldsnes - "Norway's birthplace".

When we reach Nedstrand, there will be a choice of two different experiences. One is a hike to the popular mountain formation of Himakånå (ca 2 hours hike). The second is visiting The Treetop Park – an experience for the entire family – great fun and phyisical activity for everyone.

TOUR FACTS

- Duration: Day-tour
- Meeting point Bus: Bus from the pier .
- Meeting point Boat: Pick up at the pier 15 min walk to boat



SEA FISHING IN THE NORTH SEA

We sail through the Smedasundet and pass through the idyllic city islands before heading west. Our experienced captain will look for good fishing areas with a very rich ocean life. We throw the line over and try our luck. You will be surrounded by spectacular scenery on the trip.

TOUR FACTS

- Duration: 3 hours
- Meeting point: Pick up at the pier 15 min walk to boat
- Means of transport: Fishing vessel



VIKING ADVENTURE EXPERIENCE

Our RIB boats take you through the Smedasundet and along the urban islands. This shipping route was called Nordvegen in the Viking Age, and has given Norway its name. We pass islands and islets before arriving at historic Bukkøy on Avaldsnes - "Norway's birthplace". Here you are welcomed by Vikings, who present our local Viking history at the Nordvegen History Center. There will be Viking activities, mead and food at the authentic Viking farm.

- Duration: 2-3 hours
- Meeting point: Pick up at the pier 15 min walk
- Means of transport: RIB-boat






Many opportunities for bike rides. You can choose between cycling in the terrain, or in the city/region. We can offer regular bikes, or electric bikes. City bikes, or mountain bikes.











UNNI MARIE ROSEMALING

Unni Marie has her special Gallery, and products consists mainly of her own Rosemaling painted items (Old norwegian tradition). In addition she sells various articles, souvenirs, trolls, wooden items and much more.




ARQUEBUS MUSEUM

One of Norway's largest World War II museums. The museum takes the visitor through the dramatic history of the occupation on April 9th up to the liberation in 1945.

One of the most distinctive aspects of the museum is the 100 mannequins wearing different civil and military clothes from the Second World War. There are several scenes from the war depicted by using vehicles, equipment, and even a reconstructed street!







HOME AND GARDEN VISIT

We visit the beautiful home and garden of our hosts, Anne and Leif Bjarte. They live in a charming wooden house from 1884. In their own words; "the house and the garden live together in quiet harmony, and the simplicity is the beauty of the place".

> roses, and an old stone stair leads you into they cultivate tomatoes, cucumbers, chili, the house. The garden includes several into sections, each with a different expression. is a place for silence and beauty. There are quite a few herb spices to be found,

AN OLD STONE PATH leads you into the old which are used in both food and drinks. In garden. This is the place for perennials and the garden there is also a greenhouse where apricots, and other plants for eating. Nature hundred different plant species. It is divided is close by, and there is a rich bird life. This








"THE HOUSE AND THE GARDEN LIVE TOGETHER IN QUIET HARMONY, AND THE SIMPLICITY IS THE BEAUTY OF THE PLACE".



9

RØLDAL





RØLDAL STAVE CHURCH

Røldal stave church, built between year 1200 and 1250, is the most important tourist attraction in the rural parts of Røldal. The stave church is one of the most known pilgrim churches and was the second most important pilgrim destination after Nidarosdomen in catholic times. The reason for this is the crucifix, which is still in the church, that according to tales has a healing power every midsummer.







PULPIT ROCK

Preikestolen, also known as the Pulpit Rock or Preacher's Rock, is one of the most popular hiking trips in the region. Situated at the scenic Lysefjorden Fjord on the west coast of Norway, this is the perfect outing for nature lovers seeking adventure. Going on this hike, you're in for a true wow-experience as you reach the Pulpit Rock.

- **Duration:** full day tour. Scenic route
- Means of transport: boat or bus.
 The walking trip will take you about
 4 5 hours return, including a short stop at the top.



FOLGEFONNA GLACIER








FOLGEFONNA GLACIER



TOUR FACTS

- Duration: Full day tour
- Means of transport: Bus. Scenic route.
- Who can join: The blue ice trip suits
 everyone over seven years of age in normal
 health. The tours are adjusted to suit the
 needs and abilities of the participants.
- Season: Mid-May until mid-August



SALMON SAFARI AT MO LAKSEGARD

Fitted out with a survival suit, snorkel and mask, you commence the salmon safari by floating freely along with the powerful current of the Suldalslågen River.

THIS IS AN ADVENTURE in nature of a totally different kind: A salmon darts by. Another is standing still, striving against the current. A guide follows your progress from a nearby canoe. Mo Laksegard also offer activities such as wilderness camps, Burma bridge, river expedition, fishing, abseiling, and a visit to Mo´s local brewery.

TOUR FACTS

- Duration: Full day tour
- Distance from cruise pier: 1.5 h
- Means of transport: Bus. Scenic route.

96

97



ACTIVITY PARK

Great fun for everybody in gorgeous surroundings.

EXPERIENCE AN exciting world from the treetops! An active and fun-filled day of excitement and mastery. A memorable day where you can challenge yourself and your loved ones. Here, the adults have just as much fun as the kids. Just enjoy!

- Distance from cruise pier: 45 min. Scenic route
- Means of transport: bus.
- Capasity: 200 persons










FRØNSDAL - FARM VISIT **AND ACTIVITIES**



Frønsdal Activity Farm gives you the possibility to try bow and arrow, axe throwing, beach volleyball or horseshoe throwing. You can borrow a canoe or boat to row on the lake. Horse back riding and pony's are among the children's favorites. A meal can be served in the sami tent, with room for 50 people.

- Distance from cruise pier: 45 min
- Means of transport: bus















HAGLAND FARM



Enjoy the scenery, visit the farm and see the animals. Sit down, relax and enjoy the local food in the open air house in the wood.

- Distance from cruise pier: 20 min
- Means of transport: bus











A lot of fun, cooperation and competition in activities like sumofootball, "wipeout", obsticle race, pillowfights, mechanich surfingboard and more. We promise lots of laughter and dedication!

- Distance from cruise pier:
- Means of transport: bus
- Capasity: 70 persons





MINIGOLF AND 18 HOLE

TOUR FACTS

- Distance from cruise pier:

- Capasity Mini Golf: 80 persons per hour



Experience the beauty of the courses in the land of the Viking Kings, and the fun of playing Mini Golf at the "Golf Farm".









SEA FISHING

Enjoy! Your captain will provide you with safety instructions and behaviour at sea, and of course, a thorough lesson in the types of fish and hints about where to drop lines. Fishing lines and life vests will be provided. If you wish, a fish soup made of the day's catch can also be ordered and prepared.



- Distance from cruise pier: pick up at the pier
- Capasity: 40 persons





STIVALS

Haugesund and the surrounding region has many festivals $------\rightarrow$ throughout the year. **Check out our festivals!**

SOME OF OUR FESTIVALS

	VIKING FESTIVAL	SILDAJAZZ HAUGESUND INT. JAZZ FESTIVAL	HARBOUR DAYS	SKÅNEVIK BLUES FESTIVAL	THE NORWEGIAN INTERNATIONAL FILM FESTIVAL	SKUDE- FESTIVAL	SKUDENESHAVN INT. LITTERATUR OG KULTUR FESTIVAL
Year	Date	Date	Date	Date	Date	Date	Date
2019	69. Jun	711. Aug	1518. Aug	46. July	1723. Aug	47. July	30. Oct - 2. Nov
2020	47. Jun	59. Aug	1316. Aug	July	1521. Aug	25. July	November
2021	1114. Jun	1115. Aug	1922. Aug	July	2127. Aug	14. July	November
2022	1013. Jun	1014. Aug	1821. Aug	July	2026. Aug	30. Jun - 3. July	November

Destination Haugesund and Haugalandet is not responsible for any changes in the program as shown above.







AUGUST: THE NORWEGIAN

INTERNATIONAL

FILM FESTIVAL













www.visithaugesund.no/en/All-events/Festivals





DAYS www.havnedagene.no

www.havnedage

∠ - - - - - - -




























Contact:



Destination Haugesund & Haugalandet

VIGLEIK DUELAND

Director of tourism and cruise development

M: +47 920 84 689 vigleik@visithaugesund.no





WWW.**VISITHAUGESUND**.NO



